

# Staff Report

PLANNING DIVISION COMMUNITY & ECONOMIC DEVELOPMENT

To: Salt Lake City Planning Commission

From: Maryann Pickering, Principal Planner

(801) 535-7660

Date: December 10, 2014

Re: Church of Scientology Conditional Use (PLNPCM2014-00629)

#### **Conditional Use**

**PROPERTY ADDRESS: 709 E. South Temple Street** 

PARCEL ID: 09-32-360-008

MASTER PLAN: High Density Residential (more than 20 units per acre) and Medium

Density Residential (8-20 units per acre) – Avenues Community Master Plan

ZONING DISTRICT: RO (Residential Office) PETITION NUMBER: PLNPCM2014-00629

**REQUEST:** A request by Ray Quinney & Nebeker, P.C., representing The Church of Scientology for conditional use approval to operate a place of worship on a property less than four acres in size and within an existing office building located at 709 E. South Temple Street.

**RECOMMENDATION:** Based on the information in this staff report, Planning Staff is of the opinion that the proposed conditional use complies with the standards of approval for conditional uses and that the project is approved. The following is a motion based on this recommendation:

Based on the plans submitted, the staff report and testimony provided, I move that the Planning Commission approve PLNPCM2014-00629. No conditions of approval are required because no detrimental or adverse impacts have been identified related to the proposal.

#### ATTACHMENTS:

- **A.** Vicinity and Zoning Maps
- **B.** Site Plan
- **C.** Floor Plans
- **D.** Property Photographs
- **E.** Additional Applicant Information
- **F.** Existing Conditions
- **G.** Analysis of Standards
- **H.** Public Process and Comments
- **I.** Department/Division Comments
- J. Motions

#### PROJECT DESCRIPTION:

The proposed is a place of worship for the Church of Scientology on a parcel of land less than four acres in size. Since the property is zoned RO (Residential Office), conditional use approval is necessary before the church can operate at the site.

The Church of Scientology owns the building and will have various interior spaces associated with the worship use including: offices, study room, staff lunch room and cafeteria, nursery, fitness room, reception area and a chapel. The existing building is 40,480 square feet in size and there are no plans to alter the exterior of the building. All modifications to make the building space work for the church will be done on the interior of the building.

The property currently has 84 parking stalls on site. There are a total of 64 parking spaces in a below grade parking structure and an additional 20 surface parking stalls.

The proposed hours of operation are seven days a week. Hours on Monday to Friday would be from 9:00 a.m. to 10:00 p.m. and on Saturday and Sunday from 9:00 a.m. to 6:00 p.m. It is anticipated that the maximum number of people on the site at any time would be 75.

#### **KEY ISSUES:**

The key issues listed below have been identified through the analysis of the project, neighbor and community input and department review comments.

#### **Issue 1: Street parking**

The need for parking on the street was raised by a resident in the area. Her concern was that there would be parking on the street and in the adjoining neighborhood by church members. She discussed the issue with the applicant and representatives of the church and they assured her that street parking would not be necessary. The existing parking on the site meets the Zoning Ordinance requirements for this type of use. The resident was satisfied by this assurance from the church.

#### **Issue 2: Outdoor activities**

Another issue raised by the same resident was noisy outdoor activities taking place on the lawn area at the rear of the property and directly adjacent to the neighborhood. Representatives of the church noted their meetings and any outdoor activities would respect the surrounding neighborhood. Furthermore, Salt Lake City has adopted the County standards for noise nuisances. Outdoor activity must comply with the County standards. As with the property, the resident was satisfied with this response.

#### **DISCUSSION:**

The proposal complies with the standards for conditional use approval. The proposed use will be located within an existing building which has adequate parking and square footage for the proposed use. After analyzing the proposal and the applicable standards, Planning Staff is of the opinion that there are no impacts to adjacent properties or public ways that need to be mitigated. Therefore, Planning Staff would recommend that the request is approved.

#### **NEXT STEPS:**

If approved, the applicant will be required to obtain all necessary permits for the project as outlined above.

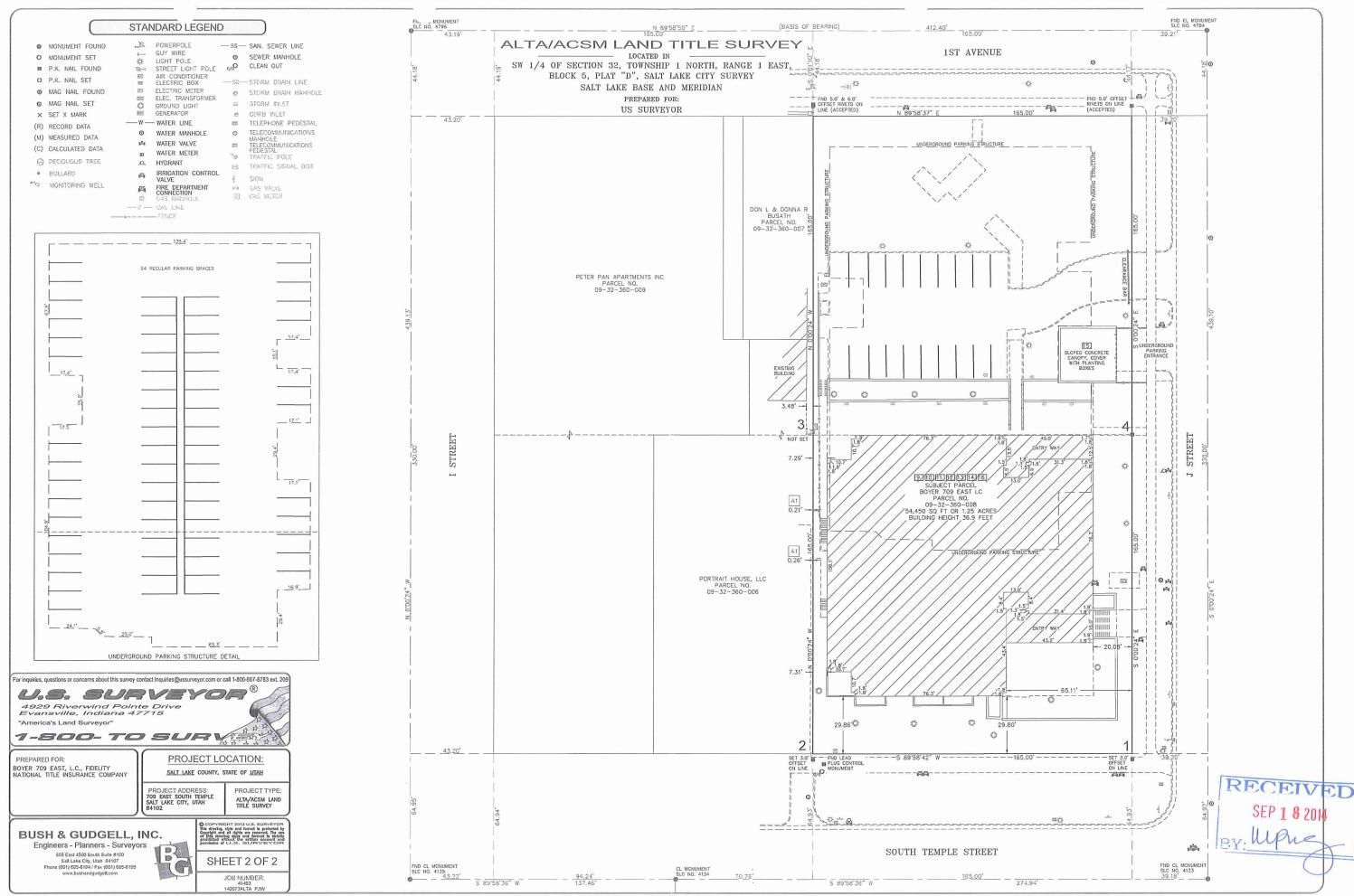
If denied, the applicant would not have city approval for the proposed place of worship in an existing office building.

## **ATTACHMENT A: VICINITY and ZONING MAPS**





## **ATTACHMENT B: SITE PLAN**



## **ATTACHMENT C: FLOOR PLANS**



CHURCH OF SCIENTOLOGY

## SALT LAKE CITY

709 SOUTH TEMPLE STREET SALT LAKE CITY, UTAH, 84103

FIRST FLOOR BLOCK PLAN





TOTAL BUILDING 40,480 GROSS SF

THIS FLOOR 14,570 GROSS SF

PLANNED KP
DRAFTED RL
SCALE 1/16"=1'-0"
DATE 06 JAN '13




CHURCH OF SCIENTOLOGY

## SALT LAKE CITY

709 SOUTH TEMPLE STREET SALT LAKE CITY, UTAH, 84103

### BASEMENT BLOCK PLAN





TOTAL BUILDING 40,480 GROSS SF

THIS FLOOR 9,840 GROSS SF

PLANNED KP
DRAFTED RL
SCALE 1/16"=1'-0"
DATE 06 JAN '13



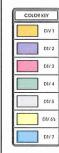


CHURCH OF SCIENTOLOGY

## SALT LAKE CITY

709 SOUTH TEMPLE STREET SALT LAKE CITY, UTAH, 84103

SECOND FLOOR BLOCK PLAN





TOTAL BUILDING 40,480 GROSS SF

THIS FLOOR 16,070 GROSS SF

PLANNED KP
DRAFTED RL
SCALE 1/16"=1'-0"
DATE 06 JAN '13

## **ATTACHMENT D: PROPERTY PHOTOGRAPHS**



Exterior of building facing South Temple Street



Exterior of building looking north on J Street.



Landscaped area on the north side of the property and adjacent to 1st Avenue.



View of the surface parking lot in the middle of the property.



Underground parking entrance off J Street.

## ATTACHMENT E: ADDITIONAL APPLICANT INFORMATION



# **Conditional Use**

	OFFICE USE (	DNLY Date Rece	aived:	Zoning:
Project #:	Received By:	O. /	1//	
0/x1PCm2014-00	1,29 W. Lengli	n 9/17	114	RO
Project Name:	to Lacar Duan		11100	Ship
201en	LEASE PROVIDE THE FOLLO	MING INFORM	ATION	orage
	TEASE PROVIDE THE FOLLO	WITTE THE OTHER	5 * 1 5 T * 200 - 200 - 2	
Request: Conditional Use Pe	ermit for Interior	Build-ou	t	
Address of Subject Property: 709 South Temple S				
Name of Applicant: A.J. Green			Phoone:	
Ray Quinney & Nebel	ker, P.C.		801-5	335-1500
Address of Applicant: 36 South State Stre		Salt Lake	City, Ut	ah 84111
E-mail of Applicant:			Cell/Fax:	
ajgreen@rqn.com; li	moore@rqn.com		801-	532-7543
Applicant's Interest in Subject I	Property:			
Owner Contract		Other: A	ttorneys	for Owner
Name of Property Owner (if dif The Church of Scie	ferent from applicant): entology of Utah			
E-mail of Property Owner: jfschouten@sciento Please note that additiona	ology.net			60-3500 Ext. 717
made public, including pro review by any interested p	staff analysis. All informat fessional architectural or er arty. AVAILABLE CON	gineering draw	ings, for the	purposes of public
			ation Please	call (801) 535-7700 if
Planners are available for or you have any questions re-	consultation prior to submit garding the requirements o	this applicatio	n.	cui (652)
you nave any quarter	WHERE TO FILE THE CON	PLETE APPLICA	TION	
	Counter	In Person:	Planning C	ounter State Street, Room 215
PO Box 1				: (801) 535-7700
Salt Lake	e City, UT 84114 REQUIRE	) FFF	7 7 8 7 7 7	
→ Filing fee of \$715 plus \$11	9 ner acre in excess of one	acre, plus addit	ional cost of	postage for mailing
notice.	5 per dere in site		*	
	SIGNAT			
→ If applicable, a notarized s	tatement of consent author	izing applicant	to act as an	agent will be required.
Signature of Owner or Agent:			Date:	
1 616	Deline		15/	eptomber SK
			REC	EIVED
			SEP	1 8 2014
				Diaco

Page 14

		SUBMITTAL REQUIREMENTS
Staff Review	1.	Project Description (please attach additional sheet) Written description of your proposal
	2.	Conditional Use Information (please attach additional sheet) If applicable, what is the anticipated operating/delivery hours associated with the proposed use
	X	What are the land uses adjacent to the property (abutting and across-the-street properties)
	X	How many employees are expected to work on-site during the highest shift
	X	If applicable, how many seats will be provided as part of the conditional use
	Х	Have you discussed the project with nearby property owners? If so, what responses have you received?
	3.	Minimum Plan Requirements
	X	One paper copy (24" x 36") of each plan and elevation drawing
	Х	A digital (PDF) copy of the each plan and elevation drawing
	Х	One 11 x 17 inch reduced copy of each plan and elevation drawing
	4.	Site Plan Site plan (see Site Plan Requirements flyer for further details)
	5.	Elevation Drawing (if applicable)
	NA	Detailed elevation, sections and profile drawings with dimensions drawn to scale
	NA	Type of construction and list the primary exterior construction materials
	NA	Number, size, and type of dwelling units in each building, and the overall dwelling unit density

#### INCOMPLETE APPLICATIONS WILL NOT BE ACCEPTED

I acknowledge that Salt Lake City requires the items above to be submitted before my application can be processed. I understand that Planning will not accept my application unless all of the following items are included in the submittal package.



1. & 2. Project Description and Conditional Use Information



## Attachment to Church of Scientology of Salt Lake City's Application for Issuance of Conditional Use Permit

#### 1. Project Description

Church of Scientology of Salt Lake City (the "Church") hereby respectfully requests that the Salt Lake City Planning Department and/or Commission, as applicable, issue a conditional use permit for a "Place of Worship Less than 4 Acres in Size" use for the Property (as defined in Section 1 of the Church's Application) that is located in the RO Residential/Office District. Currently, the RO Residential/Office District in which the Property is located does not include as a permitted use "Places of Worship Less Than 4 Acres in Size", but does include such use as a conditional use. The issuance to the Church of a conditional use permit will allow the Church to renovate the interior of the three-story (including basement) 40,480 gross square foot building located on the Property and operate the Proposed Facility (as described below).

The Proposed Facility shall be built out and divided into rooms as set forth in the attached Basement Block Plan, First Floor Block Plan and Second Floor Block Plan. The basement shall consist of various office spaces for individual and small group study, a staff lunch room, nursery, and fitness room. The first floor shall consist of various offices and study rooms, a cafeteria area (2,182 square feet), a reception area and a chapel (1,326 square feet). The second floor shall consist of study rooms, counseling rooms and offices, the largest room being 1,050 square feet.

The administrative offices will be used for routine administrative functions such as scheduling, accounting, marketing, etc. Parishioners/Students will be served in the study rooms and counseling rooms, where they will engage in individual or small group study and/or counseling sessions. Most of these rooms shall be used in the evenings and on weekends by Parishioners/Students for individual study and small group courses and counseling.

The renovation and operation of the Proposed Facility is consistent with the general purposes and intent of the Zoning Ordinance and is compatible with and implements the planning goals and objectives of the City. Section 21A.28.030 of the Salt Lake City Code entitled "Purpose and Intent" provides that the purpose of the Zoning Ordinance is "to promote the health, safety, morals, convenience, order, prosperity and welfare of the present and future inhabitants of Salt Lake City, to implement the adopted plans of the City, and to carry out the purposes of the Municipal Land Use Development and Management Act, title 10, of the Utah Code Annotated the "Municipal Act")." The Municipal Act, in turn, provides that:

The purposes of this chapter are to provide for the health, safety, and welfare, and promote the prosperity, improve the morals, peace and good order, comfort, convenience, and aesthetics of each municipality and its present and future inhabitants and business, to protect the tax base, to secure economy in governmental expenditures, to foster the state's agricultural and other industries, to protect both urban and nonurban development, to protect and ensure access to sunlight for solar energy devises, to provide fundamental fairness in land use regulation, and to protect property values.

To accomplish the purposes of this chapter, municipalities may enact all ordinances, resolutions, and rules and may enter into other forms of land use controls and development agreements that they consider necessary or appropriate for the use and development of land within the municipality, including ordinances, resolutions, rules, restrictive covenants, easements, and development agreements governing uses, density, open spaces, structures, buildings, energy efficiency, light and air, air quality, transportation and public or alternative transportation, infrastructure, street and building orientation and width requirements, public facilities, fundamental fairness in land use regulation, considerations of surrounding land uses and the balance of the foregoing purposes with a landowner's private property interests, height and location of vegetation, trees, and landscaping, unless express prohibited by law.

Municipal Act, U.C.A. § 10-9a-102 (2007). In addition, the Zoning Ordinance is intended to: "[I]essen congestion in the streets or roads; . . . [p]rovide adequate light and air; [c]lassify land uses and distribute land development and utilization; [and] [f]oster the City's industrial, business and residential development." Zoning Ordinance, § 21A.28.030.

The renovation and operation of the Proposed Facility will help promote the purposes of the Zoning Ordinance. The Church's purpose is to help individuals learn to solve their problems, accomplish their goals and gain lasting happiness by making morally responsible decisions. The promulgation of these ideals will promote the prosperity, improve the morals, peace and good order, comfort and convenience of Salt Lake City.

The use of the Proposed Facility is also compatible with the general purpose of the RO Residential/Office District, which, according to Section 21A.24.180 of the code, is "to provide a suitable environment for a combination of residential dwellings and office use. This district is appropriate in areas of the city where applicable master plans support high density mixed use development." The Proposed Facility provides a "lighter office use," especially when compared to existing offices in the area that are filled during business hours throughout the week.

The Proposed Facility is in harmony with the overall character of existing development in the immediate vicinity of the Property. Uses found on the same block as the Property include Busath Photograph and the Potamac Business Center. Uses in the surrounding areas include offices for various businesses and professional services including FH Carlton & Associates, CPAs; Jenson & Gweller, PLLC; Prolung; Voices for Utah Children; a physical therapy office; Café on 1<sup>st</sup>; and various RMF-35 Moderate/High Density Multi-Family Residential uses.

Compatible uses already exist in the area, including the Masonic Temple located at 650 East, South Temple Street, and the Proposed Facility would "produce no appreciable impact on adjacent properties" and would not adversely affect adjacent properties or the City as a whole.

While according to a review of the historical use of the Property, Principal Planner Thomas Irvin represented that the Property has been used for decades as an office, and would thus be grandfathered in under the parking requirements if the intended use were for "General Office", the following calculations are provided to strengthen the argument that this Application should

be granted. The number of cars utilizing the Property will generally be less than that of a standard office building. The existing parking lot has 84 off street parking spaces that are all available for the Property (20 above ground and 64 below in the parking structure). Consequently, whether the Property is considered "General Office", part "General Office" and part "Place of Worship", or purely a "Place of Worship", the Property's existing off street parking spaces satisfy the Ordinance (as defined below).

Even if the Property is considered purely "General Office" under Salt Lake City Ordinance 21A.44.030 (the "Ordinance") the 84 spaces would be more than adequate. For "General Office", the Ordinance requires 3 spaces per 1,000 square feet of usable floor area for the main floor plus 1¼ spaces per 1,000 square feet of usable floor area for each additional level including the basement. The proposed interior build out of the Property consists of a main floor with 14,750 square feet, a second floor with 16,070 square feet and a basement with 9,840 square feet. This would result in a maximum of 77 required parking spaces:

$$\left[\frac{14,750SF}{1,000SF} \times 3\right] + \left[\frac{16,070SF}{1,000SF} \times 1.25\right] + \left[\frac{9,840SF}{1,000SF} \times 1.25\right] = 77 \text{ Parking Spaces}$$

Likewise if portions of the Property are considered "General Office" and other portions "Place of Worship", the current 84 off street parking spaces would be adequate. Under the Ordinance, a "Place of Worship" requires less parking – 1 parking space per 1,000 square feet of seating or congregation area. The proposed interior build out of the Property consists of a main floor with 14,750 square feet – 11,242 square feet of which is walkways and smaller office-type counseling rooms, 1,326 square feet of which is a chapel and 2,182 square feet of which is a cafeteria (both of which together would constitute 3,508 square feet of congregation area); a second floor with 16,070 square feet and a basement with 9,840 square feet. This would result in a maximum of 70 required parking spaces:

$$\left[\frac{11,242\text{SF}}{1,000\text{SF}} \times 3\right] + \left[\frac{3,508\text{SF}}{1,000\text{SF}} \times 1\right] + \left[\frac{16,070\text{SF}}{1,000\text{SF}} \times 1.25\right] + \left[\frac{9,840\text{SF}}{1,000\text{SF}} \times 1.25\right]$$
= 70 Parking Spaces

In the event the entire Property is considered a "Place of Worship", the parking spaces required under the Ordinance would be even less as the Ordinance only requires 1 parking space per 1,000 square feet of seating or congregation area. The proposed interior build out of the Property's total congregation area consists of a chapel on the main floor with 1,326 square feet and a cafeteria with 2,182 square feet. This would require only 4 parking spaces. Thus, regardless of how parking is calculated, the Property currently has more than sufficient off street parking to satisfy the Ordinance.

#### 2. Conditional Use Information

- a. The anticipated operating/delivery hours associated with the proposed use
  - i. The Proposed Facility will be open Monday through Friday from 9:00 am to 10:00 pm and Saturday and Sunday from 9:00 am to 6:00 pm.

- b. The land uses adjacent to the property (abutting and across-the-street properties)
  - i. Abutting and across-the-street zones include RO Residential Office, RMF-35 Moderate Density MultiFamily Residential. Abutting uses found on the same block as the Property include Busath Photograph and the Potamac Business Center. Uses across the street include offices for various businesses and professional services including FH Carlton & Associates, CPAs; Jenson & Gweller, PLLC; Prolung; Voices for Utah Children; a physical therapy office; Café on 1<sup>st</sup>; and various RMF-35 Moderate/High Density Multi-Family Residential uses.
  - ii. As stated in the Project Description, Compatible uses already exist in the area, including the Masonic Temple located at 650 East, South Temple Street, and the Proposed Facility would "produce no appreciable impact on adjacent properties" and would not adversely affect adjacent properties or the City as a whole.
- e. How many employees are expected to work on-site during the highest shift
  i. 75
- d. How many seats will be provided as part of the conditional use

There will be 112 seats in chapel plus seats in the various offices, counseling and other rooms. However, the Salt Lake City Planning department represented to us that this question is out of date as evidenced by the language in the Ordinance, which bases off-street parking on square footage. As set forth in the Project Description, the number of cars utilizing the Property will generally be less than that of a standard office building. The existing parking lot has 84 off street parking spaces that are all available for the Property (20 above ground and 64 below in the parking structure). Consequently, whether the Property is considered "General Office", part "General Office" and part "Place of Worship", or purely a "Place of Worship", the Property's existing off street parking spaces satisfy the Ordinance (as defined below).

Even if the Property is considered purely "General Office" under Salt Lake City Ordinance 21A.44.030 (the "Ordinance") the 84 spaces would be more than adequate. For "General Office", the Ordinance requires 3 spaces per 1,000 square feet of usable floor area for the main floor plus 1½ spaces per 1,000 square feet of usable floor area for each additional level including the basement. The proposed interior build out of the Property consists of a main floor with 14,750 square feet, a second floor with 16,070 square feet and a basement with 9,840 square feet. This would result in a maximum of 77 required parking spaces:

$$\left[\frac{14,750SF}{1,000SF} \times 3\right] + \left[\frac{16,070SF}{1,000SF} \times 1.25\right] + \left[\frac{9,840SF}{1,000SF} \times 1.25\right] = 77 \text{ Parking Spaces}$$

Likewise if portions of the Property are considered "General Office" and other portions "Place of Worship", the current 84 off street parking spaces would be adequate. Under the

Ordinance, a "Place of Worship" requires less parking – 1 parking space per 1,000 square feet of seating or congregation area. The proposed interior build out of the Property consists of a main floor with 14,750 square feet – 11,242 square feet of which is walkways and smaller office-type counseling rooms, 1,326 square feet of which is a chapel and 2,182 square feet of which is a cafeteria (both of which together would constitute 3,508 square feet of congregation area); a second floor with 16,070 square feet and a basement with 9,840 square feet. This would result in a maximum of 70 required parking spaces:

$$\left[\frac{11,242\text{SF}}{1,000\text{SF}} \times 3\right] + \left[\frac{3,508\text{SF}}{1,000\text{SF}} \times 1\right] + \left[\frac{16,070\text{SF}}{1,000\text{SF}} \times 1.25\right] + \left[\frac{9,840\text{SF}}{1,000\text{SF}} \times 1.25\right]$$
= 70 Parking Spaces

In the event the entire Property is considered a "Place of Worship", the parking spaces required under the Ordinance would be even less as the Ordinance only requires 1 parking space per 1,000 square feet of seating or congregation area. The proposed interior build out of the Property's total congregation area consists of a chapel on the main floor with 1,326 square feet and a cafeteria with 2,182 square feet. This would require only 4 parking spaces. Thus, regardless of how parking is calculated, the Property currently has more than sufficient off street parking to satisfy the Ordinance.

- **e.** Have you discussed the project with nearby property owners? If so, what responses have you received?
  - i. We have not discussed the project with nearby property owners.

#### 3. Plans (enclosed)

- a. One paper copy (24" x 36") of each plan and elevation drawing
- b. A digital (PDF) copy of each plan and elevation drawing
- c. One 11 x 17 inch reduced copy of each plan and elevation drawing

#### 4. Site Plan (enclosed)

a. As required by the Site Plan Requirements flyer

#### 5. Elevation Drawing (photos enclosed)

The Salt Lake City Planning Department represented to us that because no alterations will be made to the exterior cladding of the Property (the renovations will be to the interior of the Property) that the enclosed photographs of the Property's exterior would satisfy this requirement.

- a. Detailed elevation, sections and profile drawings with dimensions drawn to scale
- b. Type of construction and list the primary exterior construction materials
- c. Number, size, and type of dwelling units in each building, and the overall dwelling unit density

#### **ATTACHMENT F: EXISTING CONDITIONS**

#### **Avenues Community Master Plan Discussion**

The subject property is located within the Avenues Community planning area. The subject property is designated on the future land use map as both 'Medium Density Residential (8-20 units per acre)' and 'High Density Residential (more than 20 units per acre)'.

The Avenues Community Master Plan (1987) contains specific policies to development within the boundaries of the community planning area, listed as follows:

## Guidelines for Either Redevelopment or a New Use of Existing Structures (page 10)

"Intensity of any new use, whether new occupancy of existing buildings or redevelopment and new construction, must be less intensive than present use levels with regards to the number of persons occupying the site, parking needs, and estimated traffic generation."

"Parking lots should be designed to encourage parking on them rather than streets. Site design should include appropriate fencing, sidewalk locations, lighting, landscaping, etc."

#### **Zoning**

CN Zone Standards	Finding	Rationale
Minimum lot area and width: Minimum of 12,000 square feet and 80 feet in width	Complies	The lot is existing. It is approximately 54,450 square feet in size and 165 feet wide.
Maximum building height: 60 feet	Complies	The building is existing and is approximately 40 feet tall. No height increases are proposed.
Multi-Family Dwellings And Offices On Greater Than Twenty Thousand Square Foot Lot Area: a. Front Yard: 25 feet b. Corner Side Yard: 25 feet c. Interior Side Yard: 15 feet d. Rear Yard: The rear yard shall be 25% of the lot depth, but need not exceed 30 feet.	Complies	<ul> <li>a. Approximately 30 feet.</li> <li>b. Approximately 20 feet.</li> <li>c. Approximately seven feet.</li> <li>d. Approximately 165 feet.</li> <li>The corner side yard and interior yard do not meet the minimum requirement.</li> <li>The structure is considered a legal, noncomplying structure. The Zoning Ordinance allows a legal noncomplying structure to be used for any permitted or conditional use listed in the underlying zoning district.</li> </ul>
Maximum building coverage: 60%	Complies	Existing lot coverage is approximately 45%.

#### ATTACHMENT G: ANALYSIS OF STANDARDS

#### 21A.54.080 Standards for Conditional Use

**Approval Standards**: A conditional use shall be approved unless the planning commission, or in the case of administrative conditional uses, the planning director or designee, concludes that the following standards cannot be met:

1. The use complies with applicable provisions of this title;

**Analysis:** "Places of worship on lots less than four acres in size" is listed as a conditional use in the Residential Office (RO) zoning districts. The use does comply with applicable zoning standards that are discussed in Attachment F: Existing Conditions.

**Finding:** The proposal complies with this standard.

2. The use is compatible, or with conditions of approval can be made compatible, with surrounding uses;

**Analysis:** Most of the surrounding uses to the east, west and south of the subject parcel are similar in nature to the proposed use. Although the proposed use is a place of worship, it will be similar in nature to the existing office uses in and around the area along South Temple. The residential uses to the north are buffered by the northern half of the subject property and also have a street in between them and the subject property. Very little impact is anticipated, especially since this property operated an office use for several years.

**Finding:** The proposal complies with this standard.

3. The use is consistent with applicable adopted city planning policies, documents, and master plans; and

**Analysis:** The use is consistent with the planning policies and the Avenues Community Master Plan as discussed in Attachment F: Existing Conditions. The master plan supports redevelopment or reuse of existing buildings as proposed in this request.

**Finding:** The proposal complies with this standard.

4. The anticipated detrimental effects of a proposed use can be mitigated by the imposition of reasonable conditions. (Refer to Detrimental Impacts Chart for details)

**Analysis:** The detrimental impacts are discussed in the chart below. After analyzing each criteria listed, Planning staff has not found any impact that would cause a detrimental effect.

**Finding:** The proposal complies with this standard.

**21A.54.080B: Detrimental Effects Determination**: In analyzing the anticipated detrimental effects of a proposed use, the planning commission, or in the case of administrative conditional uses, the planning director or designee, shall determine compliance with each of the following:

	Criteria	Finding	Rationale
1.	This title specifically authorizes the use where it is located.	Complies	A place of worship (less than four acres in size) is a conditional use in the RO zoning district.

2.	The use is consistent with	Complies	The use is located on a property zoned
۵.	applicable policies set forth in	Compiles	and designated by the associated master
	adopted citywide, community,		plan as both 'high density' and 'medium
	and small area master plans and		density' residential uses. Places of
	future land use maps.		worship are typically found in residential
	•		areas. A place of worship is a conditional
			use that is compatible with these
			designations.
3.	The use is well-suited to the	Complies	The proposed use will be located within
	character of the site, and adjacent		an existing office building and no new
	uses as shown by an analysis of		facilities are proposed to be constructed.
	the intensity, size, and scale of the		The office building has existing for
	use compared to existing uses in		several years and appears to fit into the
1	the surrounding area.	Complies	surrounding neighborhood.
4.	The mass, scale, style, design, and architectural detailing of the	Complies	The proposed use will be located in a building which is similar to other office
	surrounding structures as they		buildings in and around the surrounding
	relate to the proposed have been		area. Other places of worship can also be
	considered.		found in the area.
5.	Access points and driveways are	Complies	The applicant intends to use the existing
J.	designed to minimize grading of	Compiles	parking area and access driveways to the
	natural topography, direct		site. Traffic for the most part will utilize
	vehicular traffic onto major		South Temple Street and J Street for
	streets, and not impede traffic		accessing the proposed property. There
	flows.		is not anticipated to be any impact to
			existing traffic flows and the City's
			Transportation Division has initially
			approved the request.
6.	The internal circulation system is	Complies	Internal circulation already exists in
	designed to mitigate adverse		place for the proposed site.
	impacts on adjacent property		
	from motorized, non-motorized,		
7.	and pedestrian traffic. The site is designed to enable	Complies	The site is legated within an existing
7.	access and circulation for	Complies	The site is located within an existing developed area where sidewalks and
	pedestrian and bicycles.		streets already provide access and
	pedestrian and bicycles.		circulation for pedestrians and bicycles.
8.	Access to the site does not	Complies	The City's Transportation Division did
	unreasonably impact the service		not indicate any issues with street level of
	level of any abutting or adjacent		service.
	streets.		
9.	The location and design of off-	Complies	The proposed site already has a total of
	street parking complies with	*	84 parking stalls for the building. 20
	applicable standards of this code.		parking spaces are provided in a parking
			lot and the remaining 64 are provided in
			an underground parking structure. The
			number of parking spaces is adequate for
			the proposed use. If during the building
			permit process it is determined that the
			site does not have adequate parking, the
			applicant will be required to identify
			alternative parking solutions that comply
			with the Zoning Ordinance.

10.	Utility capacity is sufficient to support the use at normal service levels.	Complies	The proposed use has access to all necessary utilities.
11.	The use is appropriately screened, buffered, or separated from adjoining dissimilar uses to mitigate potential use conflicts.	Complies	The proposed use will be located within an existing building designed as an office. The proposed place of worship is not anticipated to have more of an effect on the surrounding area than the previous office uses.
12.	The use meets City sustainability plans, does not significantly impact the quality of surrounding air and water, encroach into a river or stream, or introduce any hazard or environmental damage to any adjacent property, including cigarette smoke.	Complies	The proposed use plans to utilize an existing building and will not need to complete any exterior modifications to the building. Reuse of the building meets the City's sustainability goals and it does not anticipate having any negative impacts on the surrounding environment.
13.	The hours of operation and delivery of the use are compatible with surrounding uses.	Complies	The proposed hours of operation are similar to other office or commercial businesses in the surrounding area. The proposed use does intend to operate seven days a week, but with reasonable hours that are compatible with the neighborhood.
14.	Signs and lighting are compatible with, and do not negatively impact surrounding uses.	Complies	Signs and lighting will be required to meet all applicable Zoning Ordinance requirements.
15.	The proposed use does not undermine preservation of historic resources and structures.	Complies	There are no historic sites or features on property. However, the property is located in the South Temple Historic District. A Certificate of Appropriateness is required for any exterior modifications made to the building or site.

#### **ATTACHMENT H: PUBLIC PROCESS AND COMMENTS**

On October 16, 2014, a community Open House was held for the proposed conditional use. There were two community members who attended the Open House. In addition to the community members, the applicant was in attendance as were two members of the Church of Scientology.

No comments were received at that meeting, but one comment was sent in after the meeting by one of the community members in attendance. She noted that she had discussed her concerns with the applicant and other representatives and was appreciate of their willingness to be respectful to the existing neighborhood. She appreciated that they would not have a need to park on the street and that all outdoor church activities would be respectful of the area.

A copy of the written comment is attached.

There have been no other public comments at the time of publication of this staff report.

Notice of the public hearing was mailed on November 25, 2014 and the site was posted on November 25, 2014.

# Church of Scientology Public Comment Form Open House October 16, 2014



Planning and Zoning Division Department of Community and Economic Development

Name:	KUTH F. MANSVILLE
Address:	619 ISTAVE
-	SLC, Ut. 84103
-	Zip Code: 84103
Phone:	801-533-8482
Email:	rathman ville@ msn. com
Comments:	
	and the second s
M	a talking with representatives of the Churcle
of Siento	logy, They assured me that they would
not nel	d street parking (especially on 180 Ave
between	I v I streets) and that their meetings
would n	respect the neighborhood 'a quiet
donestie	environment (ie no loud barbeques)
and me	cettings in the area facing 1st Auc).
1.1	ecate their willingness & respect these request

You may submit this sheet before the end of the workshop or you can provide your comments via e-mail at maryann.pickering@slcgov.com or via mail at the following address: Maryann Pickering, Principal Planner Lake City Planning Division, PO Box 145480, Salt Lake City, UT 84114-5480. Please provide your comments by Friday, October 31.

## **ATTACHMENT I: DEPARTMENT REVIEW COMMENTS**



## Work Flow History Report 709 E SOUTH TEMPLE St PLNPCM2014-00629

Date	Task/Inspection	Status/Result	Action By	Comments
9/22/2014	Building Review	Complete	Butcher, Larry	All remodeling work must meet current adopted construction code standards.
9/22/2014	Fire Code Review	Complete	Itchon, Edward	No comments.
9/22/2014	Staff Assignment	In Progress	Pickering, Maryann	Sent an email to the applicant letting them know that the application looked complete and I would be routing it out on September 22 for comments.
9/23/2014	Transportation Review	Complete	Walsh, Barry	The narrative has noted the existing use (Office) and the existing parking stalls provide 84 along with the New use and the 77 stalls required. The survey plan shows the parking layout.  Compliance to ADA stalls and the 5% bicycle stalls is needed for full site parking calculations documentation.
9/24/2014	Zoning Review	Complete	Michelsen, Alan	No comments.
9/30/2014	Police Review	Complete	Pickering, Maryann	No comment from the Police Department per Scott Teerlink.
10/7/2014	Public Utility Review	Complete	Stoker, Justin	no comments
10/8/2014	Sustainability Review	Complete	Pickering, Maryann	No comments received.
10/9/2014	Engineering Review	Complete	Weiler, Scott	No objections. If the existing sidewalk on South Temple and "J" Street adjacent to this site has cracks or uneven joints causing tripping hazards, it is recommended that they be remedied.
10/17/2014	Community Open House	Complete	Pickering, Maryann	Open House held on October 16. Two people discussed the proposed project with staff and the applicant.

#### **ATTACHMENT J: MOTIONS**

Based on the findings listed in the staff report, it is the Planning Staff's opinion that the project meets the applicable standards for conditional use approval of a place of worship and therefore recommends that the Planning Commission approve the application as proposed.

#### **Consistent with Staff Recommendation:**

Based on the plans submitted, the staff report and testimony provided, I move that the Planning Commission approve PLNPCM2014-00629. No conditions of approval are required because no detrimental or adverse impacts have been identified related to the proposal.

#### **Not Consistent with Staff Recommendation:**

Based on the findings listed in the staff report and the testimony and plans presented, I move that the Planning Commission deny PLNPCM2014-00629. Planning Commission must support this determination with findings.